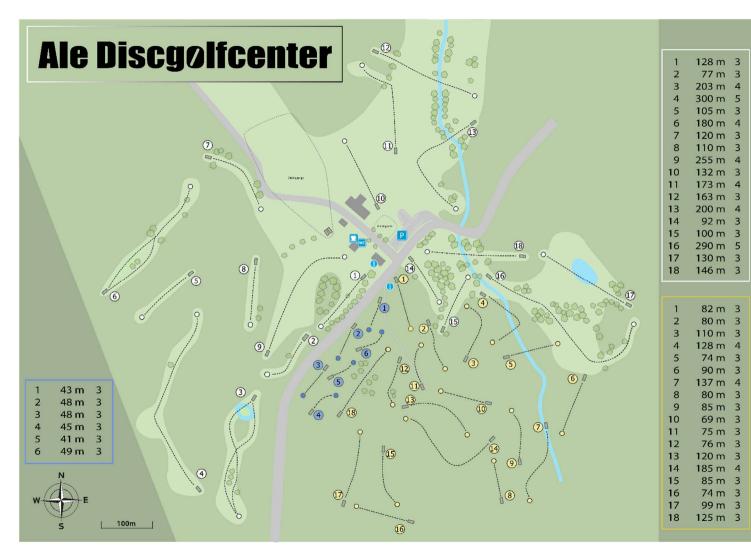
Caldy Book 2018





Shop opening hours 2018

March (from the 10 th)	10–14	Saturday and Sunday + Swedish holidays
April, May and June	10–17	Saturday, Sunday, holidays & 30 th of April
July	10–17	All days
August	10–17	All days through 12 th of August
	10–17	Saturday and Sunday
September	10–17	Saturday and Sunday
October	10-14	Saturday and Sunday

Security and environment

We continuously work to make our paths better and safer but walk carefully, you are always responsible for your own safety.

No litter of any kind should be left on the ground, this includes cigarette butts which *must* be brought back from your round both due to the risk of fire but also because of its negative impact on our environment.

Contact

www.discgolfcenter.se — check *Course status* to see that courses are open.

Phone: +46 702–36 79 88 Email: info@discgolfcenter.se

Follow us on Facebook, Instagram and YouTube

Thanks to our sponsors!









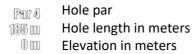


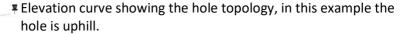
Ground under repair

If areas are marked with blue sticks this indicated ground under repair.

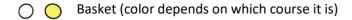
If your disc lands in this area, throw your following throw (without penalty) from the nearest point outside the area, even if this is closer to the basket.

Legend









__ _ Suggested throw line

Distance to sweet spot

White sticks mark OB. Other things can mark OB as well, in these cases, this is noted on the hole map.

If a disc crosses OB and is lost OB happens before "lost disc", therefore the OB rules apply.

Fairway

OB

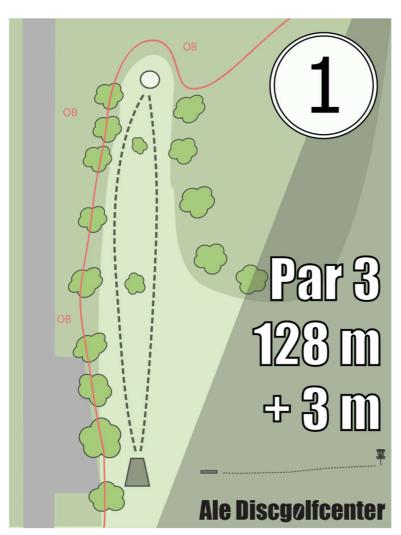
Rough

Water, always OB

Temporary water

Mandatory, disc must pass where the arrow points

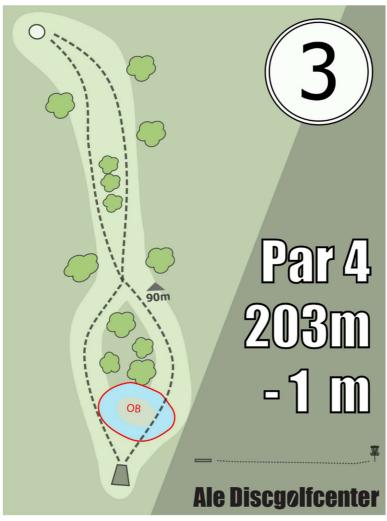
Drop-zone (DZ)



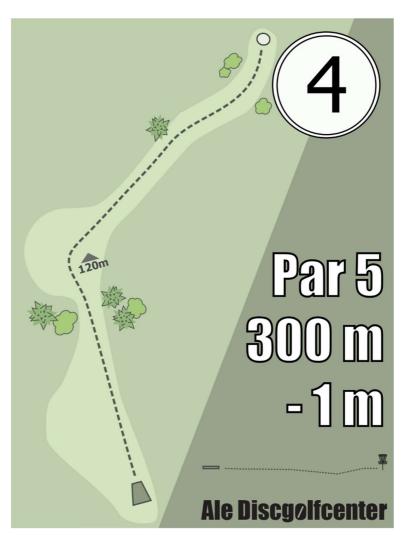
420 ft long, +10 ft uphill



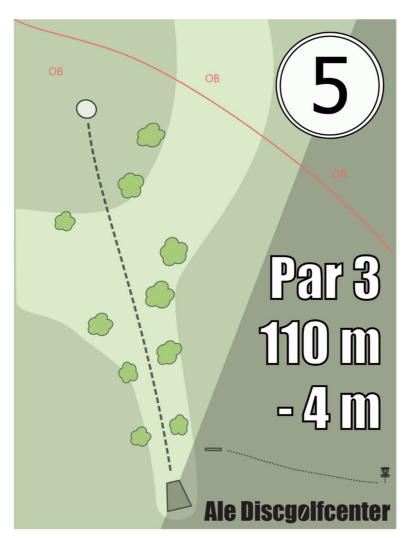
253 ft, +3 ft



Re-tee if tee-shot is OB. 666 ft, -1 ft



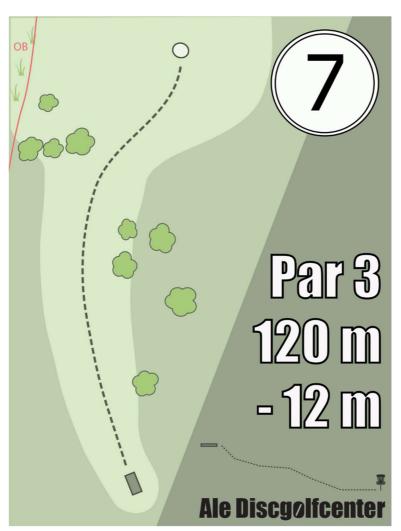
1,309 ft, +3 ft



361 ft, -13 ft



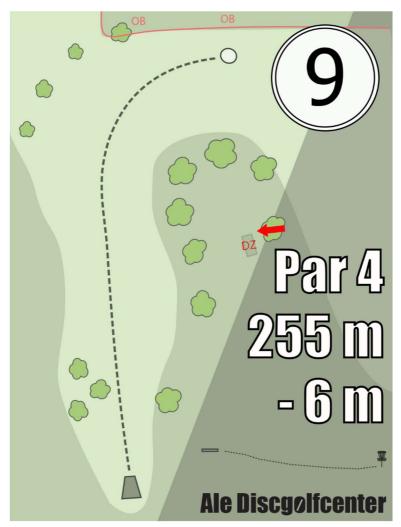
683 ft, +30 ft



394 ft, -39 ft

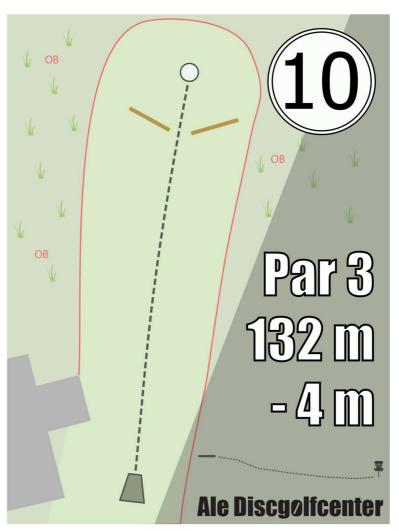


361 ft, +13 ft



Throw from DZ if mandatory is missed.

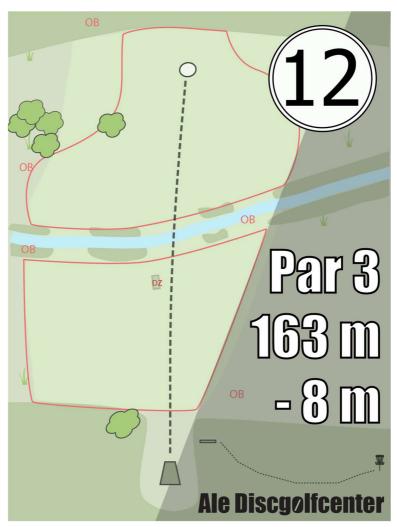
837 ft, -20 ft



433 ft, -13 ft



568 ft, +33 ft



If tee-shot lands OB, use DZ, use provisional disc from DZ if you're unsure.

535 ft, −26 ft



If tee-shot misses 1^{st} mando, retee. If tee-shot 656 ft, -13 ft lands OB, use 1^{st} DZ. If 2^{nd} mando is missed, use DZ next to mando

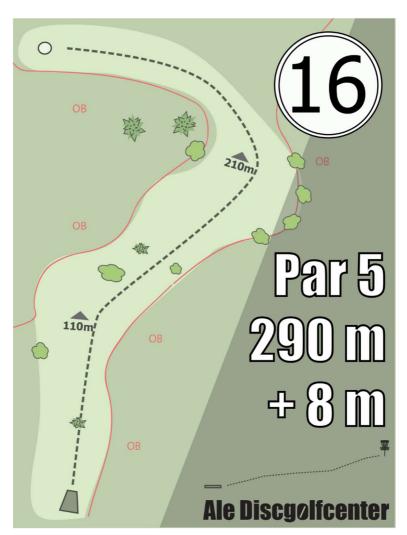


302 ft, +3 ft

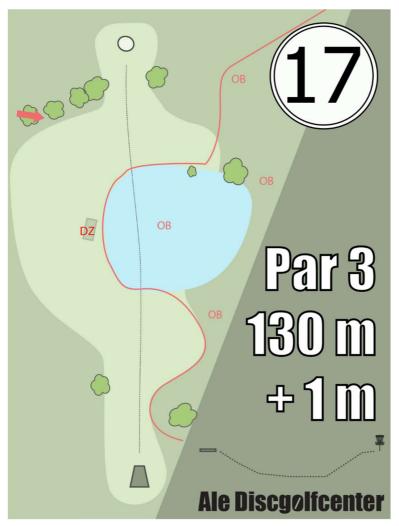


Use DZ if tee-shot is OB.

328 ft, -33 ft

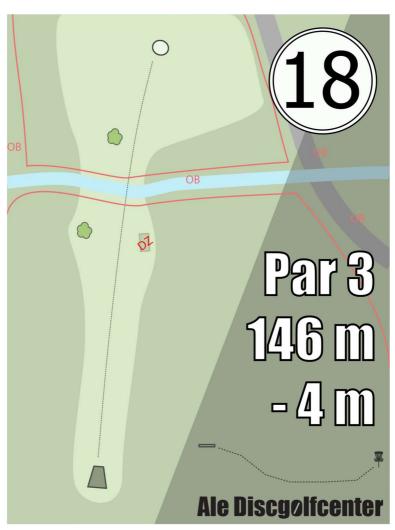


951 ft, +26 feet



Use DZ if tee-shot is OB or if any shot misses the mandatory.

427 ft, +3 ft

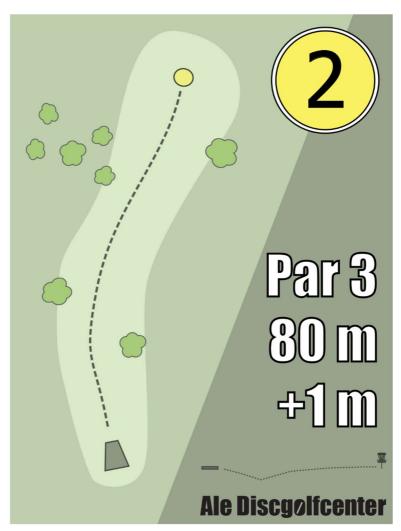


If tee-shot lands OB, use 1 DZ.

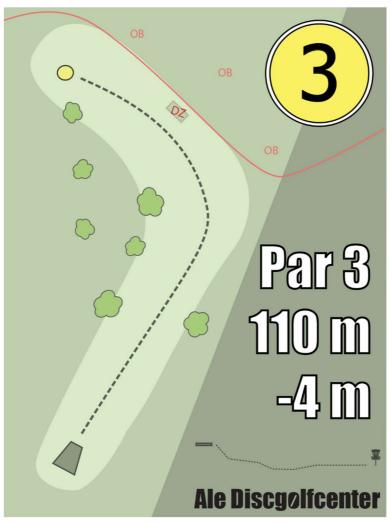
479 ft, -13 ft



259 ft long, +13 ft uphill

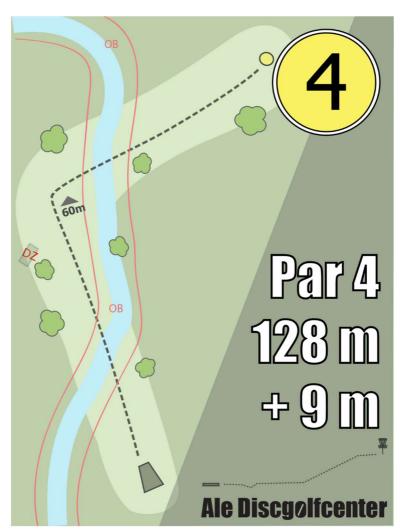


263 ft, +3 ft



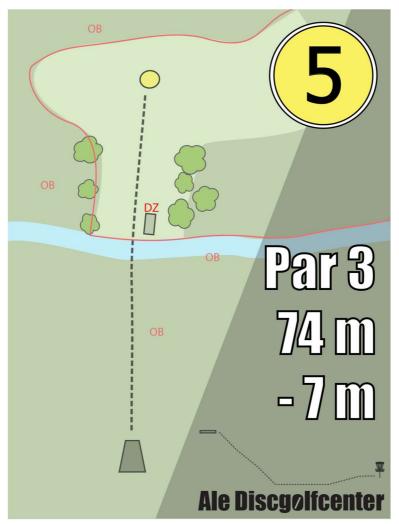
OB line is marked with tree logs, use DZ if tee-shot is OB.

361 ft, -13 ft



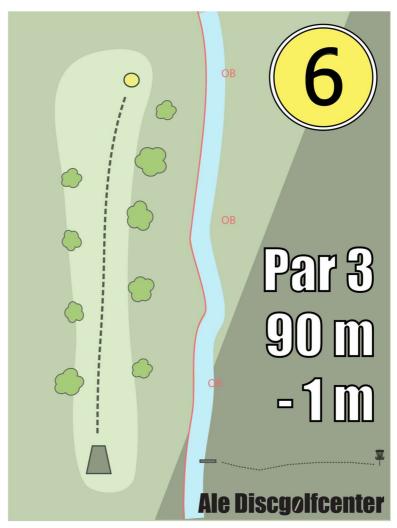
OB lines are marked with tree logs, use DZ if tee-shot is OB.

420 ft, +30 ft



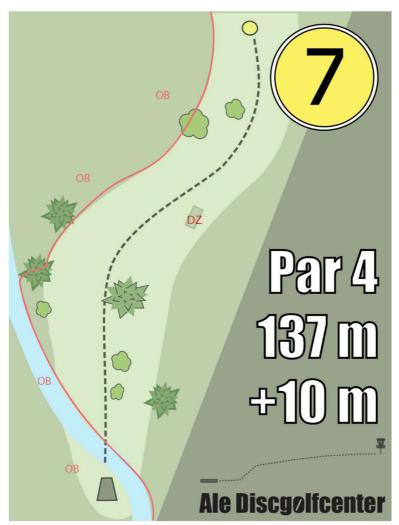
OB is marked with tree logs, OB-sticks and waterline. Use DZ if disc never passes safe area.

243 ft, -23 ft

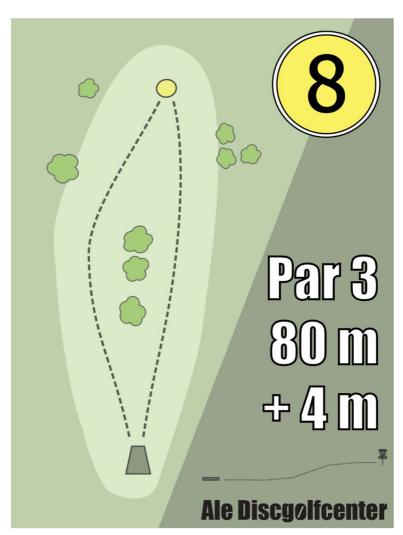


The waterline marks the OB.

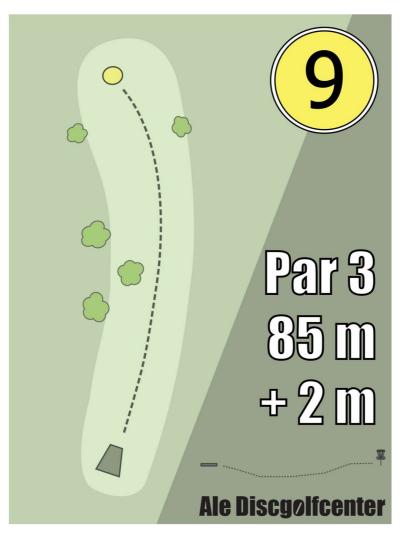
295 ft, -3 ft



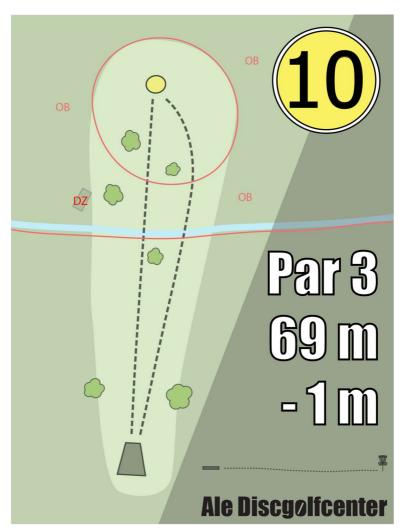
OB is marked with tree logs, OB-sticks, 450 ft, +33 ft stone fence and water line, use DZ if tee-shot is OB.



263 ft, +13 ft



279 ft, +7 ft



OB is marked with tree logs. Use DZ if tee-shot is OB.

226 ft, -1 ft



246 ft, +3 ft



249 ft, 13 ft



The temporary water is marked with sticks. 394 ft, –10 ft If you land in it, you may use the DZ without penalty.



Use the DZ nearest to a missed mandatory.

607 ft, ±0 ft



279 ft, -10 ft



243 ft, -7 ft



325 ft, +10 ft



410 ft, -10 ft